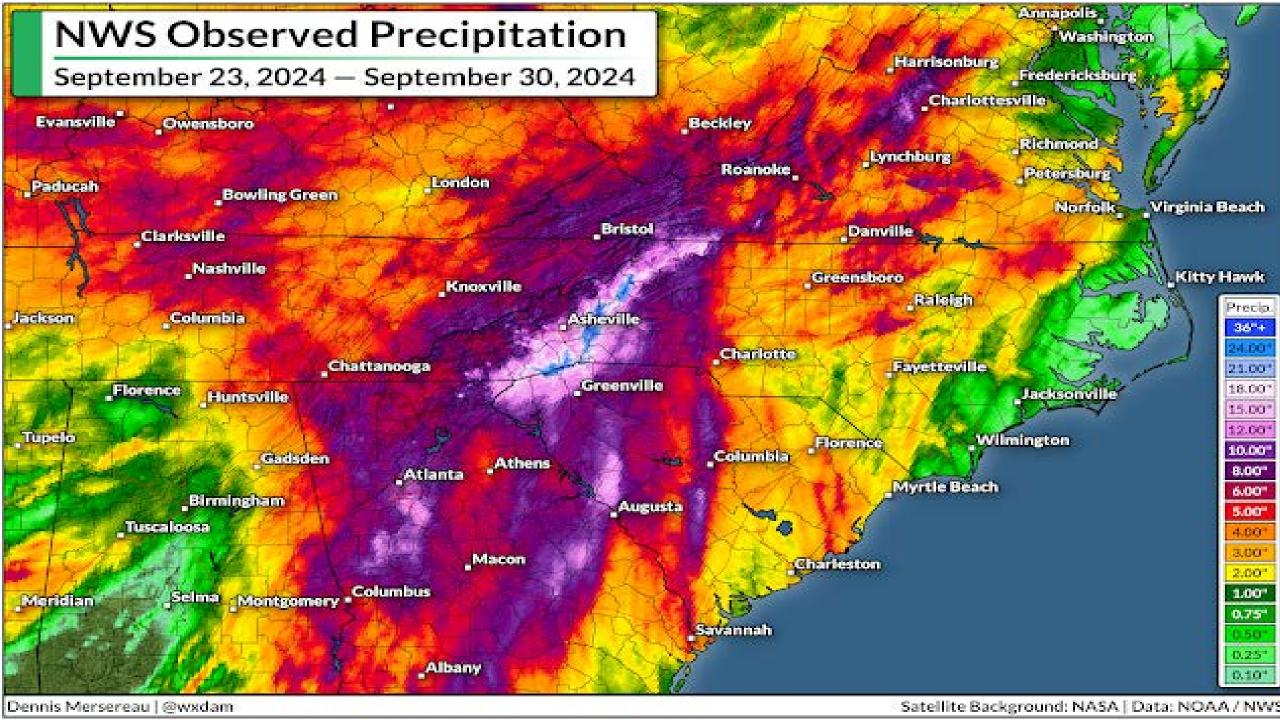


ACS and Hurricane Helene Response

ACS Users Group May, 2025

Integrity Innovation Teamwork Excellence





Hurricane Helene – Reality of Data at Work

Emergency Response

- Population
- Occupancy
- Age
- Disability

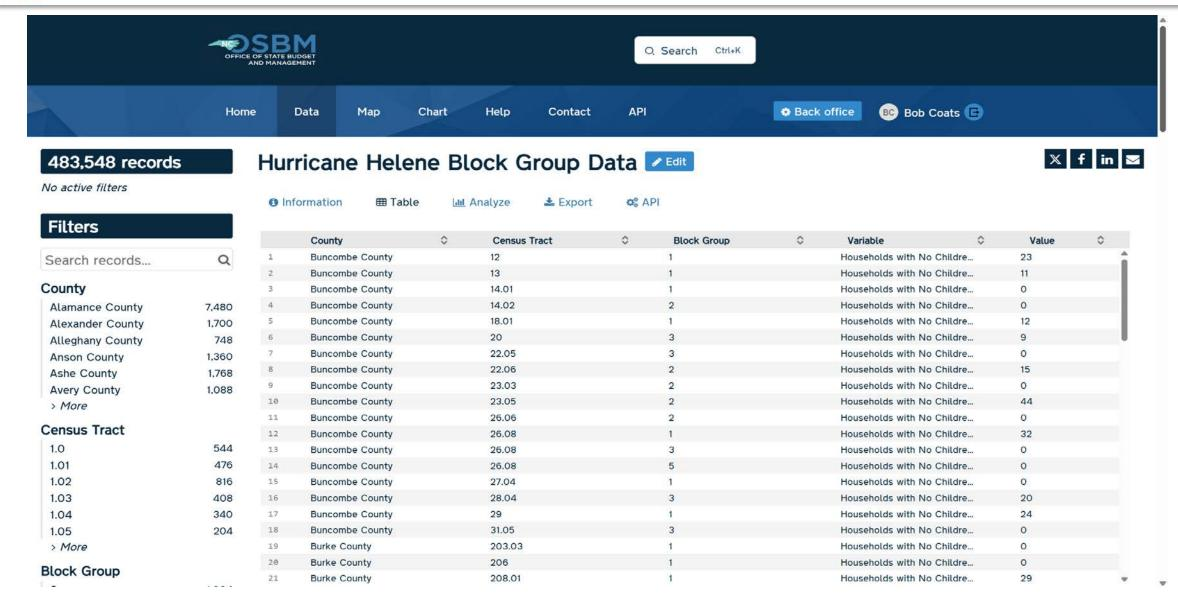
Damage Assessment and Recovery

- Tenure
- Value
- Year of Construction
- Vehicle Availability
- Commuting





Hurricane Helene LINC Dataset – linc.osbm.nc.gov





Hurricane Helene LINC Visualization – https://linc.osbm.nc.gov/pages/nc-helene/

Home

Data

Map

Chart

Help

Contact

API

Back office



BC Bob Coats E

Hurricane Helene in North Carolina

Western North Carolina was heavily impacted by Hurricane Helene. The data below are baselines for areas considered in damage needs assessments going forward. These are small examples of detailed datasets available from state and federal agencies that will be helpful in recovery planning.

Visit the Data Catalog, for more information from this category and the other 14 categories.



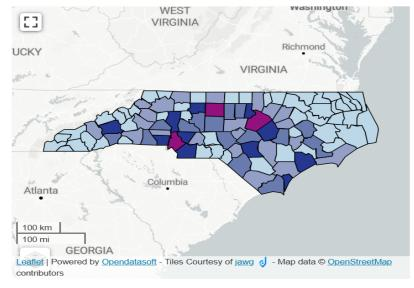
Select a county:

County

Alexander County Alleghany County **Anson County** Ashe County **Avery County Beaufort County** Bertie County **Bladen County** Brunswick County **Buncombe County Burke County**

Alamance County

2024 Projected Population



POPULATION AND HOUSING	
2024 Projected Population:	10,978,531
2022 Population 5 and Over Speaking English Less than Very Well:	451,823
2024 Total Housing Units:	4,945,646
2024 Total Group Quarters:	7,372
2022 Households Without Internet:	428,715
2022 Households With No Vehicles Available:	220,103
2022 Occupied Housing Units Overcrowded/Incomplete Plumbing:	768
2020 Urban Population:	6,964,727
2020 Rural Population:	3,474,661
2020 Urban Housing Units:	3,095,162
2020 Rural Housing Units:	1,613,548

Helene brought record rainfall, flooding, and destruction to western North Carolina

30+

Inches of local rainfall

1.4K

Landslides

1,000-year

96

North Carolina casualties

900K

Homes and businesses without power

39

FEMA disasterdeclared counties

Helene survivors in western North Carolina will require a range of support

55%

of population experiencing housing cost burden

500K+

people over 18 living with disabilities

1.4M

people enrolled in Medicaid

12%

of population is without health insurance

12%

of population is below the poverty line

18%

of population is above the age of 65



Photo credit: NCDOT – Hickory Grove | Source: OSBM, US Census Bureau

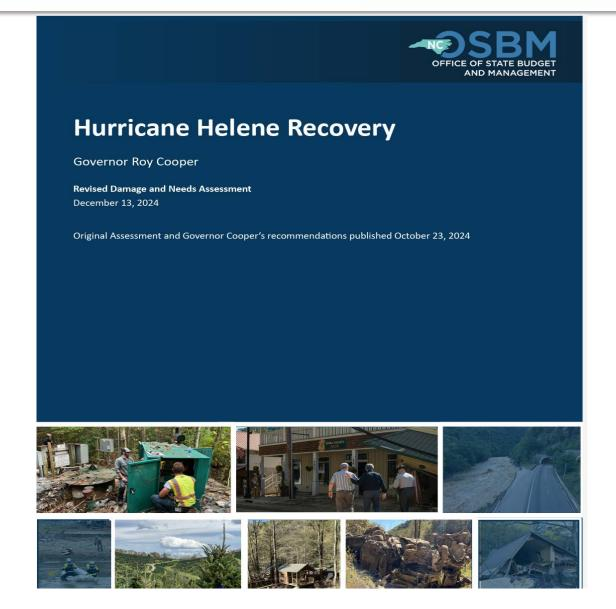


Hurricane Helene Damage Needs Assessment - https://www.osbm.nc.gov/hurricane-helene-dna

Final Helene Damage Needs Assessment was published on December 13, 2024

\$59.6 Billion

Huge thanks to the US Census Bureau team working with at the Helene emergency response headquarters for providing data assistance!







Bob Coats 984-236-0687 Bob.Coats@osbm.nc.gov

Governor's Census Liaison,
North Carolina State Data Center
Demographic and Economic Analysis Section
NC Office of State Budget and Management